

LESSONS LEARNED FROM THE ENHANCED BELGIAN E-LEARNING-ORIENTED IBSC CERTIFIED "HYDROGRAPHIC SURVEYING CAT. B" PROGRAM

Alain De Wulf¹, Jana Ameye², Axel Annaert², Greet Deruyter³, Philippe De Maeyer¹

1. Department of Geography, Ghent University, Belgium

- 2.Institute for Hydrography, Antwerp Maritime Academy, Belgium
 - 3. Department of Civil Engineering, Ghent University, Belgium











Hydrographic Surveying education in Belgium

Why?

Where?

Format of the cat.B program in Belgium

Theory

Fieldwork

Quality assessment

International Cooperation

Entry requirements







Hydrographic Surveying education in Belgium

Why?

Where?

Format of the cat.B program in Belgium

Theory

Fieldwork

Quality assessment

International Cooperation

Entry requirements





WHY STARTING IN 2012 WITH HYDROGRAPHIC EDUCATION IN BELGIUM?

Before 2012 there was no hydrographic education in Belgium. Most belgian surveyors are engineers or land surveyors ("Master of Science in Geomatics and Surveying", "Master of Science in Land Survey Engineering Technology"…) without IHO cat.A/cat.B accreditation.

Usually these surveyors received an additional "on the field" training by their employers (mainly 2 big dredging companies DEME and JAN DE NUL).

For the moment there are more than 500 hydrographic surveyors working for Belgian Companies or hydrographic offices, almost all without IHO/IBSC accreditation.







Why?

HPAS!

HPAS CORNER – IFHS

(hydrography.earth/hpas)

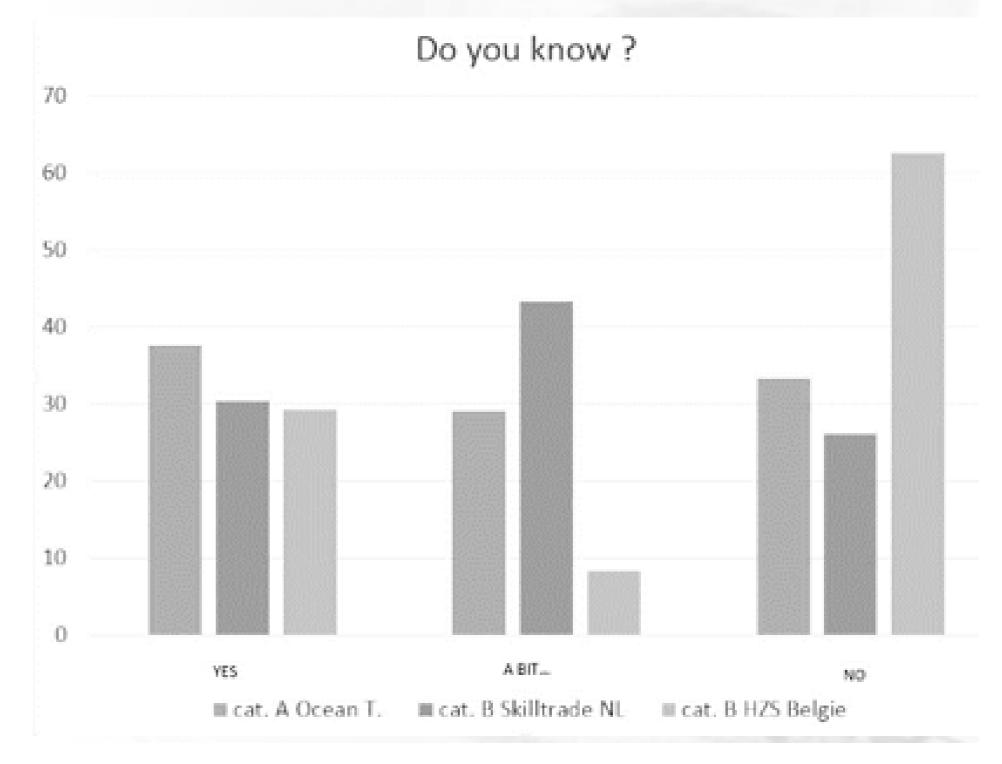
	Applicant Qualification and Experience							
	Category A	[Category B		Surveying Degree		Certificates/Diplomas	
Affiliate	Certificate or proof of study.		Certificate or proof of study.		Certificate or proof of study.		Certificate or proof of study.	
Level 2	1 years relevant experience.		2 years relevant experience.		Additional formal courses. 3 years relevant experience.		Additional formal courses. 4 years relevant experience.	
Level 1	2 years relevant experience including supervisory time.		Additional formal courses. 3 years relevant experience including supervisory time.		Additional formal courses. 5 years relevant experience including supervisory time.		Additional formal courses. 7 years relevant experience including supervisory time.	
Level Ø	10 years relevant experience including supervisory time.		15 years relevant experience including supervisory time.		16 years relevant experience including supervisory time.		N/A	





Hydrographic Education in the Benelux

- A "IHO cat. A hydrography" offered by the "Maritime Institute Willem Barentsz" (Terschelling, the Netherlands);
- A "IHO cat. B hydrography" offered by the private company "Skilltrade" (the Netherlands);
- A "IHO cat. B hydrography" offered by the "Antwerp Maritime Academy (Antwerpen. Belgium), together with Ghent University.





Outside Benelux: Cat. A in Hafencity University Hamburg (Germany) and ENSTA Brest (France)



Hydrographic Surveying education in Belgium

Why?

Where?

Format of the cat.B program in Belgium

Theory

Fieldwork

Quality assessment

International Cooperation

Entry requirements





HISTORY OF THE ESTABLISHMENT OF THE BELGIAN CAT. B PROGRAMME

In 2012, a partnership was formed between:

The "Institute for Hydrography" was established within the "Antwerp Maritime Academy" (ISO 9001-2008 certified and reviewed by internal and external audits (by "Det Norske Veritas"), as hosting institute of the programme.





Ghent University (> 50.000 students, > 15.000 employees).

And many partners...



































Hydrographic Surveying education in Belgium

Why?

Where?

Format of the cat.B program in Belgium

Theory

Fieldwork

Quality assessment

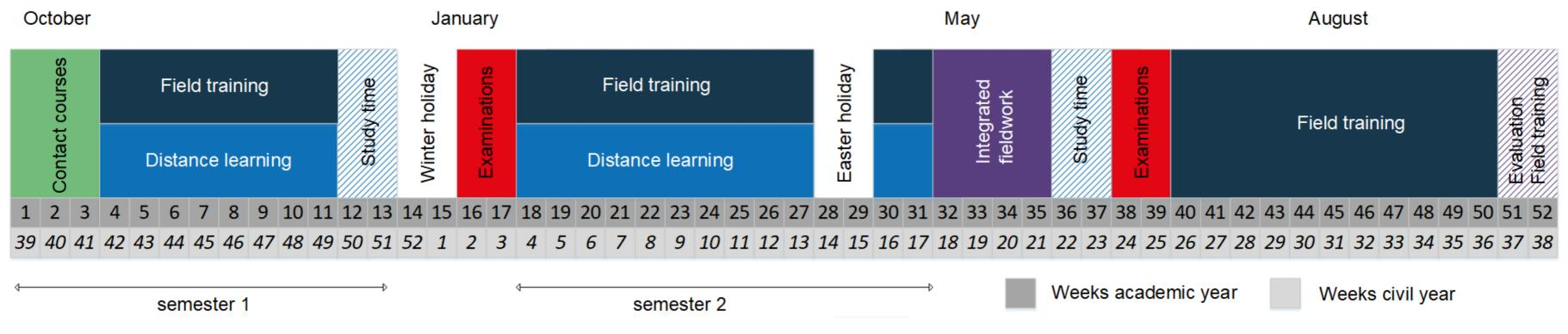
International Cooperation

Entry requirements





THE HYDROGRAPHY B POSTGRADUATE HAS A DURATION OF ONE CALENDAR YEAR (END SEPTEMBER – END SEPTEMBER).









Hydrographic Surveying education in Belgium

Why?

Where?

Format of the cat.B program in Belgium

Theory

Fieldwork

Quality assessment

International Cooperation

Entry requirements





COURSES

It has a total of 60 ECTS (European credit transfer system).

36 ECTS are for theoretical courses.

24 ECTS are for fieldwork.





BLENDED PROGRAM STRUCTURE

36 ECTS are for theoretical courses.

- 18 ECTS are given by the Antwerp Maritime Academy, 18 ECTS by Ghent University.
- The lecturers of the courses are all specialised in their field and affiliated not only to the Antwerp Maritime Academy or Ghent University but also to Flanders Hydraulic Research, the FlemishHydrographic Office and the hydrographic industry (Deme, Jan De Nul, GEOXYZ,...).
- Theoretical « classroom » lectures (3 weeks) as « introduction / basic knowledge »
- CBT (computer-based training) = « E-learning » using an educational internet platform for extra
 theory and theoretical/practical computer exercises and assignments (spread over 10+14 weeks):
 - « UFORA » from UGent
 - « Flowsparks » from AMA





FULL PROGRAM

Course	ECTS	professor	institute
ICT	3	Haosheng Huang	UGent
Navigation	6	Axel Annaert	AMA
Safety	3	Axel Annaert	AMA
Seamanship	3	Axel Annaert	AMA
Water levels and flow	3	Yves Plancke	AMA
Geodesy and cartographic systems	3	Philippe De Maeyer	UGent
Hydrographic Surveying	6	Alain De Wulf	UGent
Data Management	3	Haosheng Huang	UGent
Geology and Geophysics	3	David Van Rooij & Vera Van Lancker	UGent
Legal Aspects	3	Gwendoline Gonsales	AMA
Fieldwork	24	Axel Annaert	
Total	60		







Hydrographic Surveying education in Belgium

Why?

Where?

Format of the cat.B program in Belgium

Theory

Fieldwork

Quality assessment

International Cooperation

Entry requirements





BLENDED PROGRAM STRUCTURE

24 ECTS are for FIELDWORK, subdivided in


- « Field training » (720 hours = equivalent to
 - 18 weeks or 90 working days at 8hours/day and 5 days/week
 - 10 weeks or 60 working days at 12 hours/day and 6 days/week)
 - in >1 private companies (Deme, JDN, GEOxyz, Fugro Survey, etc.).
- « Integrated fieldwork » (4 weeks, in the month of May) including two weeks of hydrographic campaign in Ostend
- All fieldwork is recorded in a « training record book ».





Structure:


 WEEK 1: Equipment testing, visit and training on bridge and dredging simulator, visit to Flanders hydraulics, survival exercises,...












Structure:

WEEK 2 + 3: Ostend hydrographic campaign (bathymetric acquisition)

Training supervised by field experts from GeoXYZ, Jan De Nul, Deme, Flemish








Structure:

- WEEK 2 + 3: Ostend hydrographic campaign (bathymetric acquisition)
- Sensor checks
- Vessel installation
- Vessel offsets
- Vessel calibration
- Patch test
- Hydrographic survey





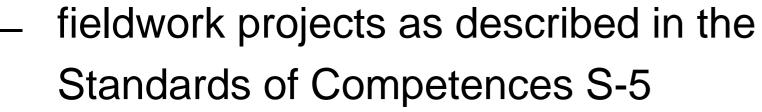


024 in Rostock-Warnemünde

Structure:

WEEK 2 + 3: Ostend hydrographic campaign

- LiDAR
- Photogrammetry
- **Total Station**
- Levelling
- **GNSS**










HYDRO 202

Structure:

WEEK 4: Processing (QPS, Autoclean,...), map production, volume computation





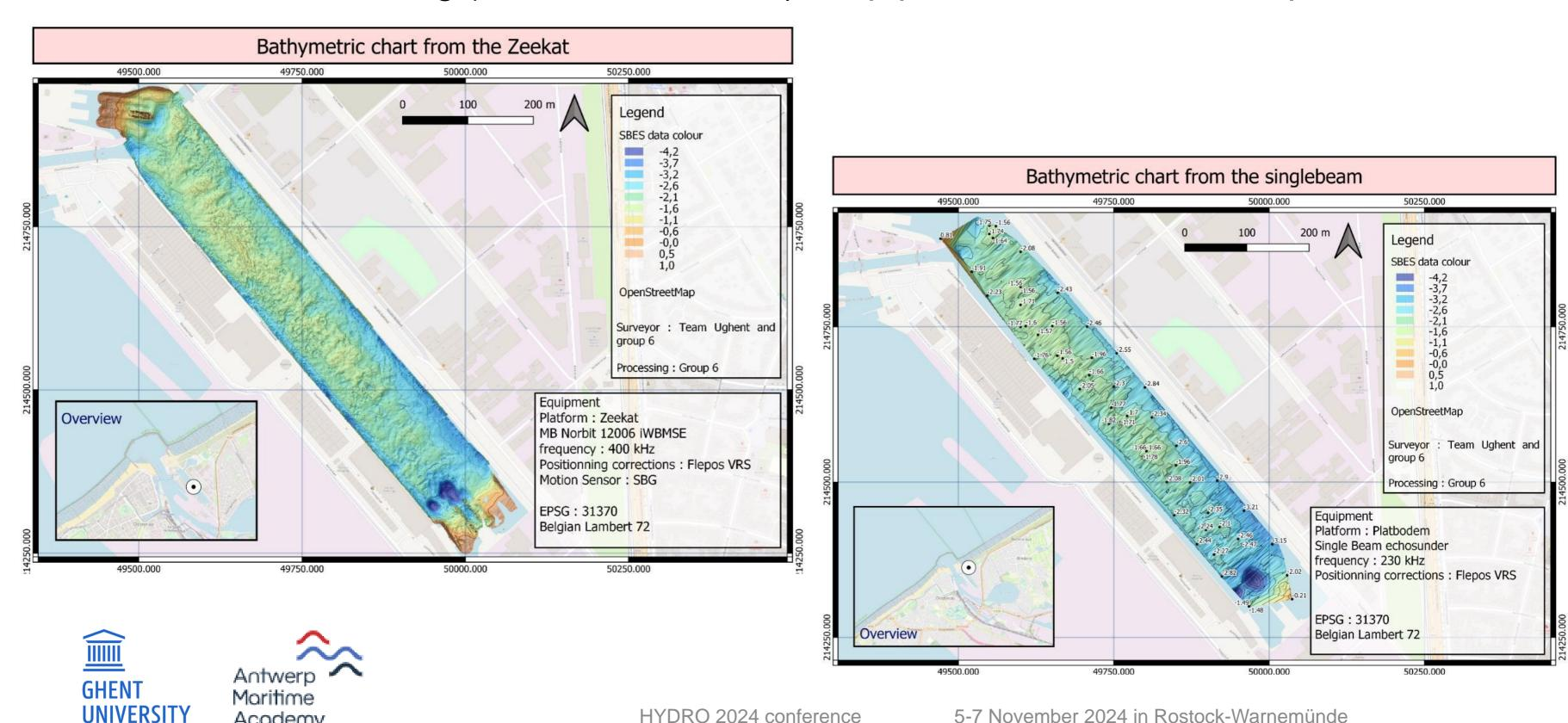


Academy

Structure:

Academy

WEEK 4: Processing (QPS, Autoclean,...), map production, volume computation





Hydrographic Surveying education in Belgium

Why?

Where?

Format of the cat.B program in Belgium

Theory

Fieldwork

Quality assessment

International Cooperation


Entry requirements





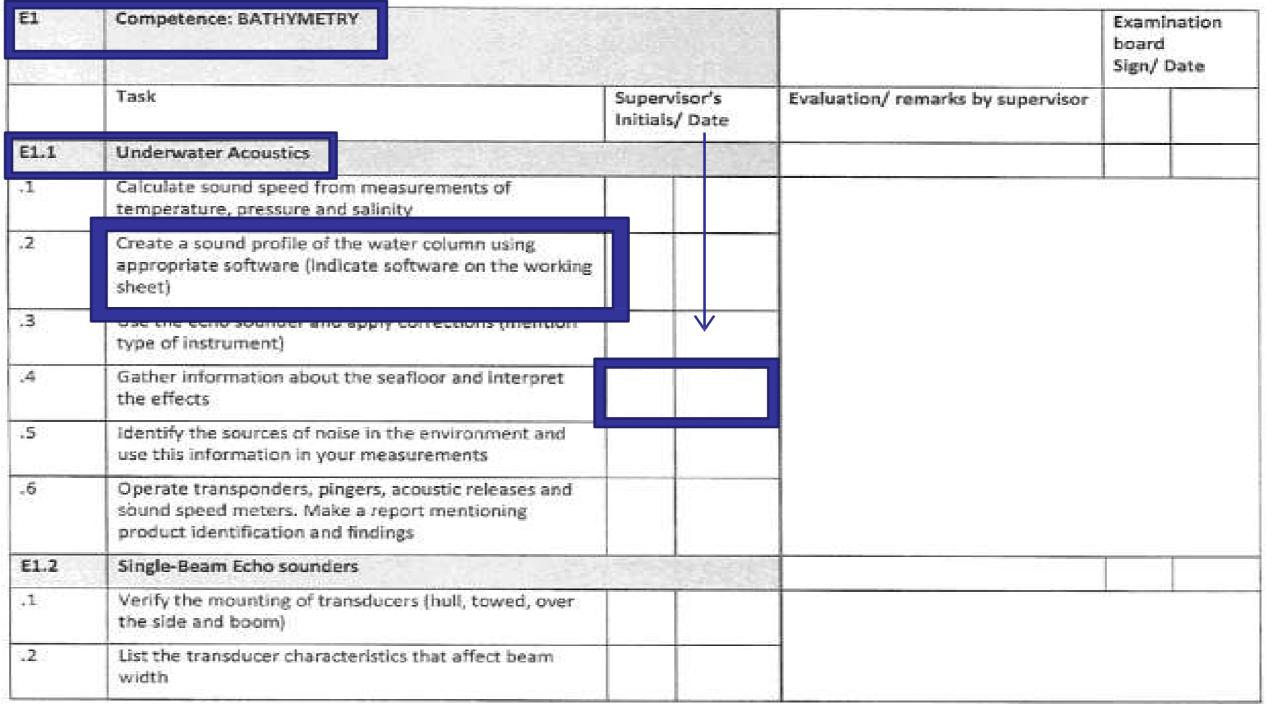
EVALUTATION OF THE FIELD TRAINING BY USING A TRAINING RECORD BOOK

EXAMPLE FROM THE 'LIST OF TRAINING TASKS AND COMPETENCES ACHIEVED'











Hydrographic Surveying education in Belgium

Why?

Where?

Format of the cat.B program in Belgium

Theory

Fieldwork

Quality assessment

International Cooperation

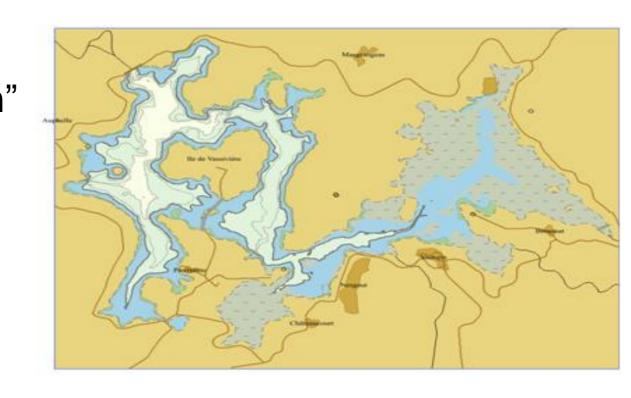
Entry requirements





OPEN TO INTERNATIONAL COOPERATION: E.G. VASSIVIERE PROJECT

 In 2012 and 2013 there was the possibility for the students to participate in an "European Union Erasmus Intensive Program" which aimed at providing intensive courses jointly proposed by european universities, ENSTA Bretagne (France), Ghent University (Belgium) and HCU University (Germany), and the CIDCO (Interdisciplinary Centre for the Development of Ocean Mapping) (Canada) and at organizing a hydrographic and topographic surveying camp.



 This project took place at the "Lake of Vassivière", one of France's largest artificial lakes exploited by EDF, France's global energy company and was coordinated by Prof. Nicolas Seube (ENSTA).









Hydrographic Surveying education in Belgium

Why?

Where?

Format of the cat.B program in Belgium

Theory

Fieldwork

Quality assessment

International Cooperation

Entry requirements







Brief application procedure

Application portfolio

 Send completed application portfolio with required documents to HZS-IVH

Registration fee

• Payment registration fee

nterview

Participate in the interview

iition Fee

Payment tuition fees

nrolmen Enrolment







Start of the courses: Last week of September

Bachelor Degree

Or Equivalent from an European university or college, or from an overseas institution recognised by its government. Legalised copy of diploma.

Mathematics & Physics

Attested through recognised higher education diploma supplement. Diploma supplement should mention at least the items as specified by IHO Standards.

English language

Proficiency proven by first degree EU English language programme, TOEFL, IETS, GWAT or alternative proof.



CAT. B PROGRAMME COORDINATION: HYDROGRAPHY@HZS.BE

Global information:

https://studiekiezer.ugent.be/2024/postgraduate-hydrography-b-en

Study Guide with detailed curriculum

https://studiekiezer.ugent.be/2024/postgraduate-hydrography-b-en/programma


Entry/admission requirements:

https://studiekiezer.ugent.be/2024/postgraduate-hydrography-b-en/informeerje











Hydrographic Surveying education in Belgium

Why?

Where?

Format of the cat.B program in Belgium

Theory

Fieldwork

Quality assessment

International Cooperation

Entry requirements





LESSONS LEARNED FROM THE ENHANCED BELGIAN E-LEARNING-ORIENTED IBSC CERTIFIED "HYDROGRAPHIC SURVEYING CAT. B" PROGRAM

1. Communication

- Blended learning & electronic platforms => steep learning curve for students and professors. An extra administrative support (50%) appeared to be needed and was engaged.
- Feedback from the students and staff is asked each year to improve the program.

2. Motivation

- A high level of self-discipline and intrinsic motivation was assumed when assignments and project work were given.
 This was a bit too optimistic for the significant subgroup of professional bachelor students.
- Therefore, a strict planning with compulsory intermediate moments of feedback and assessment have been foreseen to stimulate the self-activation of the students.

3. Organization

- Organizing the 4 weeks of the "integrated fieldwork" in the port of Ostend for more than 25 students with 7 partners and 5+ vessels with complex equipment/sensors involved is an enormous logistic operation. It requires a year long preparation and still a lot of flexibility in the execution. Student groups for the integrated fieldwork should be maximum 3 students (preferably).
- A search for even more vessels is challenging as it requires more experts: USV's are not requiring less guidance!













Contact & Information:


Hydrography@hzs.be

Jana.Ameye@HZS.be

Alain.DeWulf@UGent.be

Axel.Annaert@HZS.be





Ghent University, Department of Geography, Ghent (Belgium)





ritime Academy, Institute for Hydrography, Antwerp (Belgium)

thanks







